
## TOOLS



## **ORTOPHOTOS**

Evolution of the metropolitan coastline in the southern area of Barcelona. Municipality of Castelldefels.



**1956.** Natural habitats in the coastline and a sparsely populated area inland. Source: Barcelona Provincial County.



**1992.** Intensification of urbanisation and construction of infraestructure: the beach is devoid of vegetation.

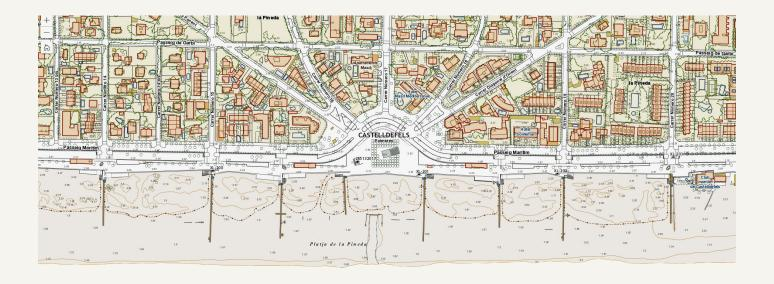


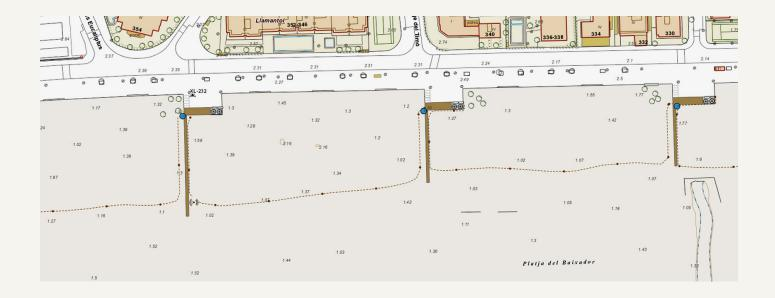
**2020.** After six years of actions to recover the dune areas, vegetation is growing and a continuous green strip can be seen along the beach. Source: AMB.



## CARTOGRAPHY

A specific cartography of the coastline has been produced with ArcGis, including protected areas and all elements associated to the uses and services on the beach. Maps below show the cordoned-off areas, walkways, containers, showers, service modules, etc.







## SIGNAGE

